

Route 40 Transit-Plus Multimodal Corridor Project

Seattle Bicycle Advisory Board Meeting August 5, 2020







Presenters





Kay YesuwanSeattle Department
of Transportation
Project Developer



Jeff Sangillo CDM Smith Transportation Planner



Mike Bjork CDM Smith Transportation Planner







Agenda



- 1. Route 40 Background
- 2. Project Objective & Scope
- 3. What we heard to date
- 4. Concepts Ideas, request for SBAB input
- 5. Current Schedule & Funding
- 6. Next Steps









1 Route 40 Background

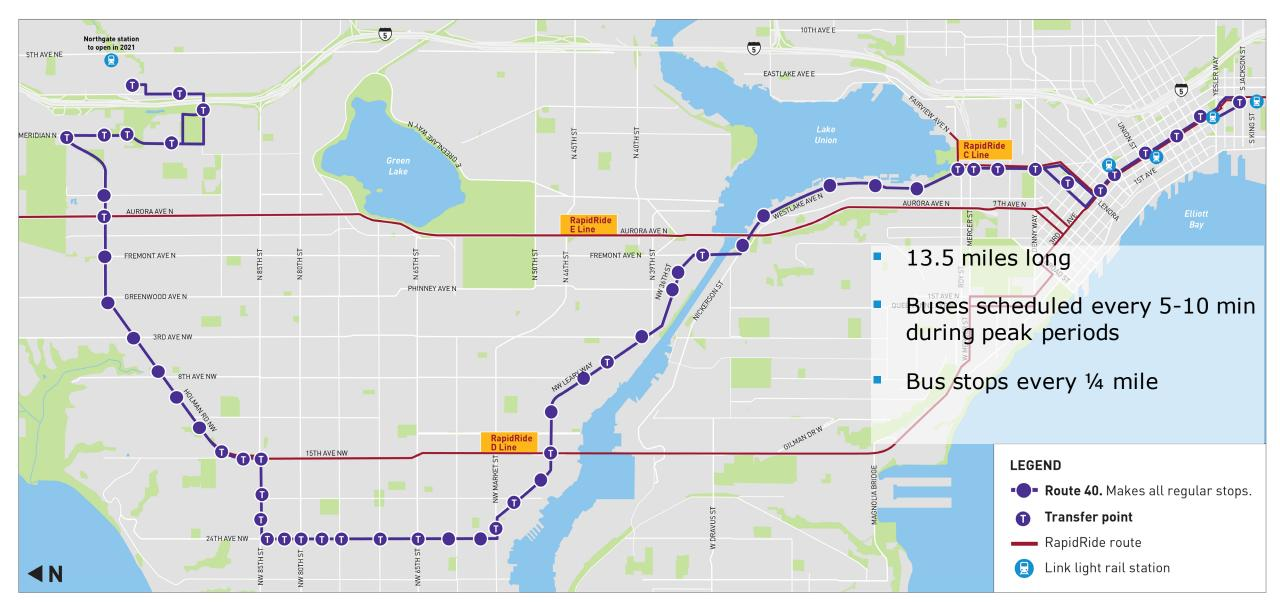






Route 40 Introduction







2 Project Objective & Scope







Route 40 Transit Plus-Multimodal Corridor Project Objectives



Route 40







- Make bus trips faster and more reliable, now and in the future
- Make it safer and easier to get to and on the bus
- Respond to community needs and priorities
- Fulfill Levy to Move Seattle commitments

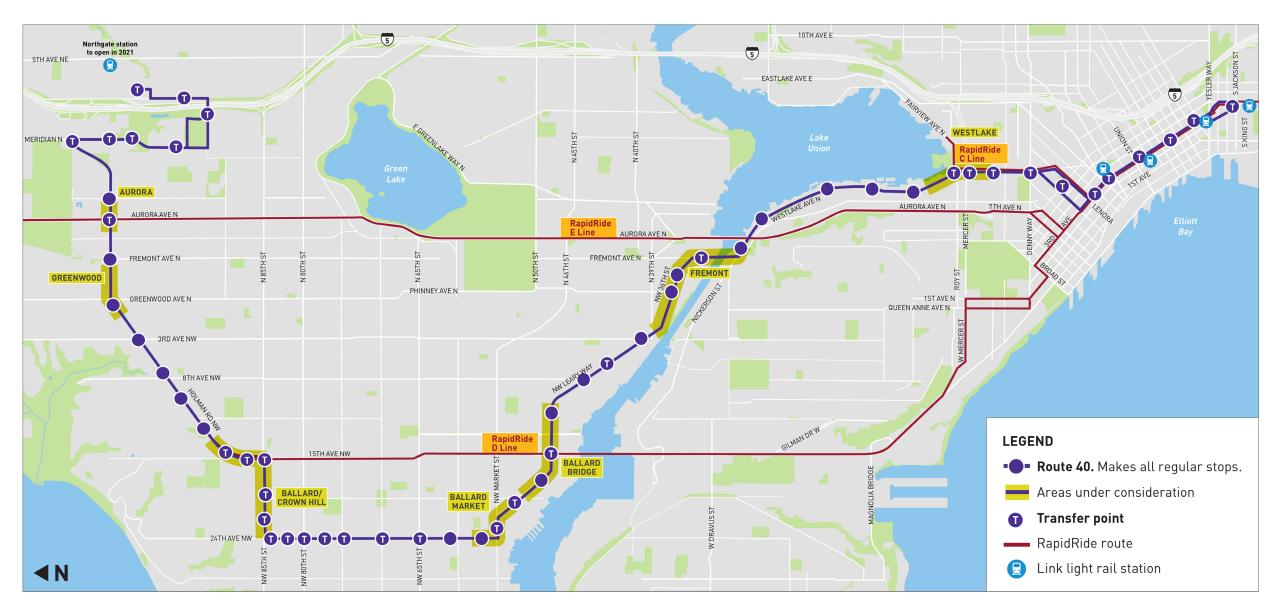






Route 40 TPMC Target Study Segments







3 What we heard to date







Who We Heard From

- Online survey opened 2/24/2020 to 4/3/2020, received 1060 responses
- King County operator ride along and survey
- 40 attendees of 6/30/2020 virtual meeting









1060 Online Survey Responses









What We Heard So Far



ROUTE 40 RIDER PRIORITIES



1. Bus speed and reliability improvements



2. Walking and bicycle accessibility improvements and new crossings



3. Keeping cars and freight moving



4. Reducing traffic speeds for safety reasons



5. Keeping parking along the route









4 Concepts Ideas

Study Segments – Draft

Request for SBAB input







Route 40 Concept Ideas











- Transit stops
 - Bus bulb outs
 - Stop relocation/consolidation
 - Extended bus zone
- Bus Lanes
- Roadway
 - Queue jumps
 - Turn restrictions
 - Channelization
 - Curb bulbs















Route 40 Concept Ideas - Walking & Biking



Route 40











WALKING AND BIKING **PROJECT IDEA RANKINGS**



1. Improved sidewalks and crosswalks



2. Accessible ramps and curbs at intersections



3. Improved bike paths and crossings

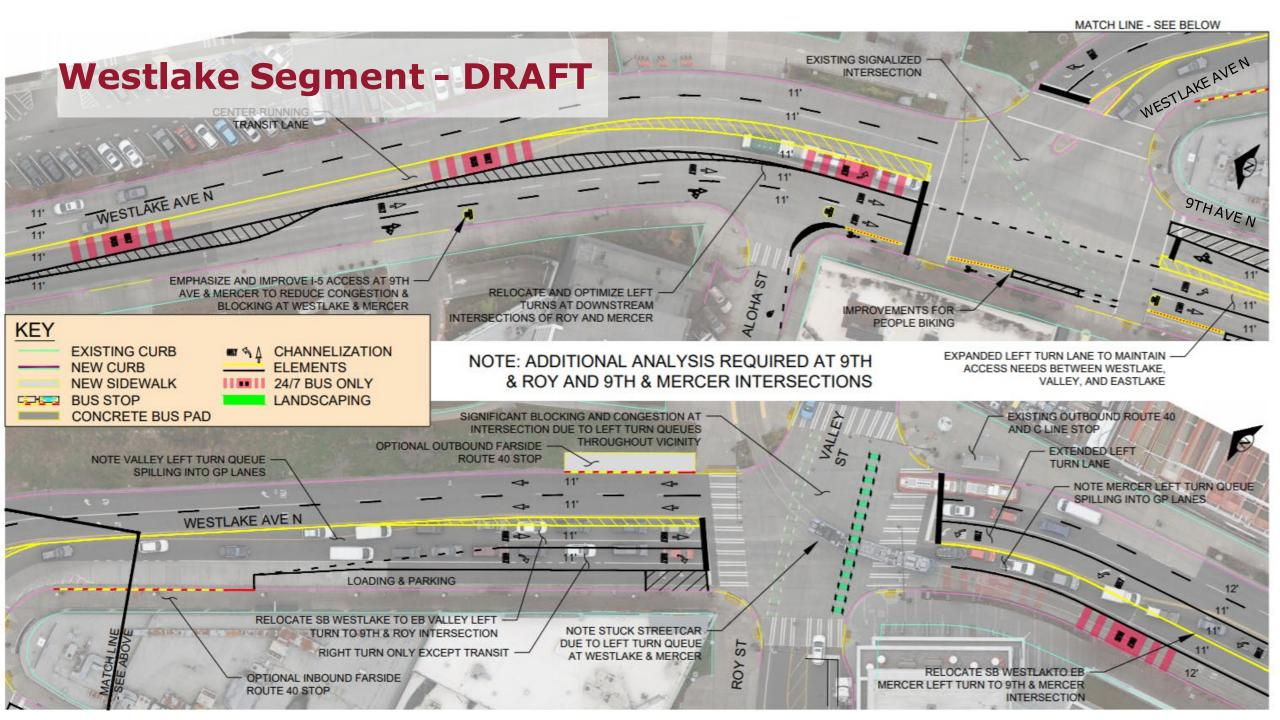


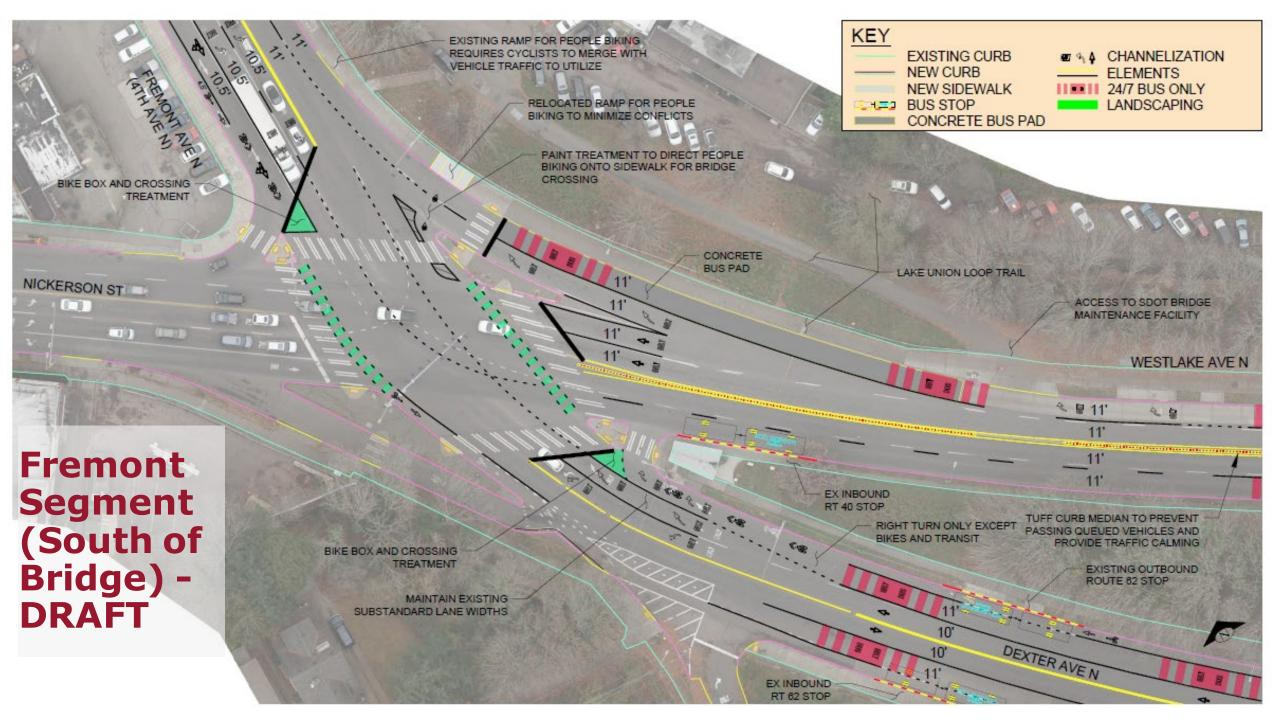
4. Improved bike connections

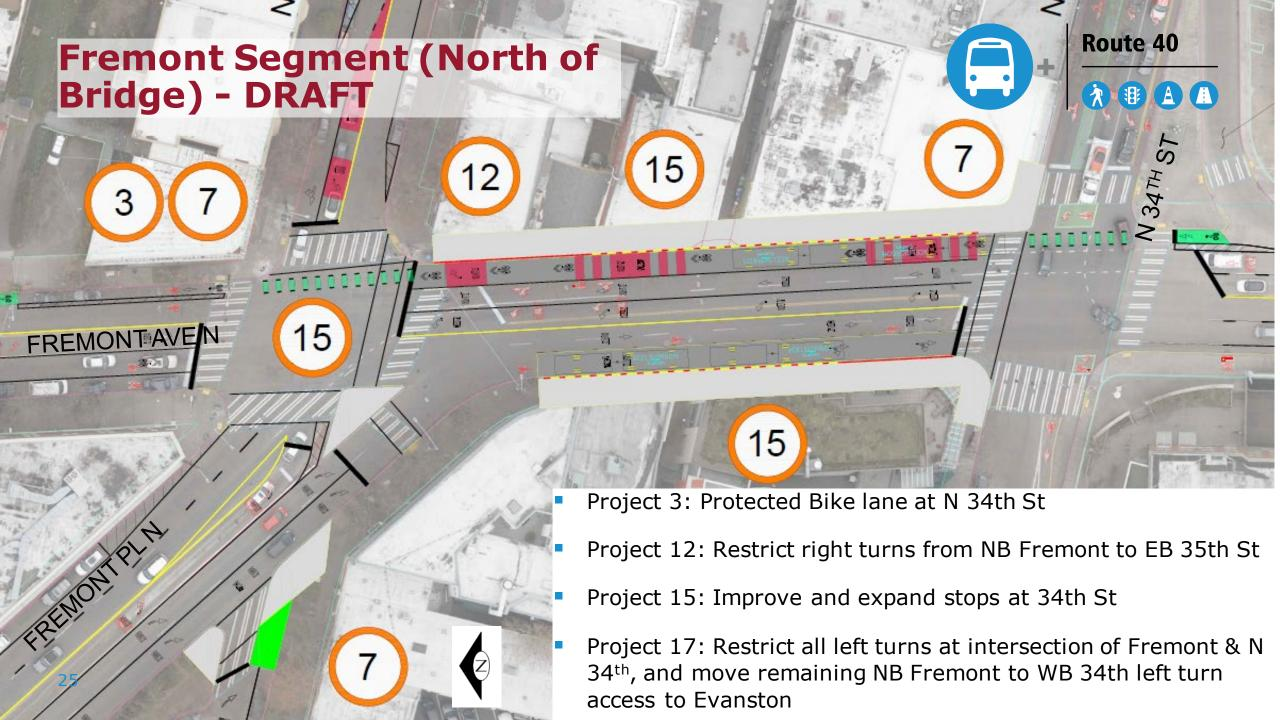






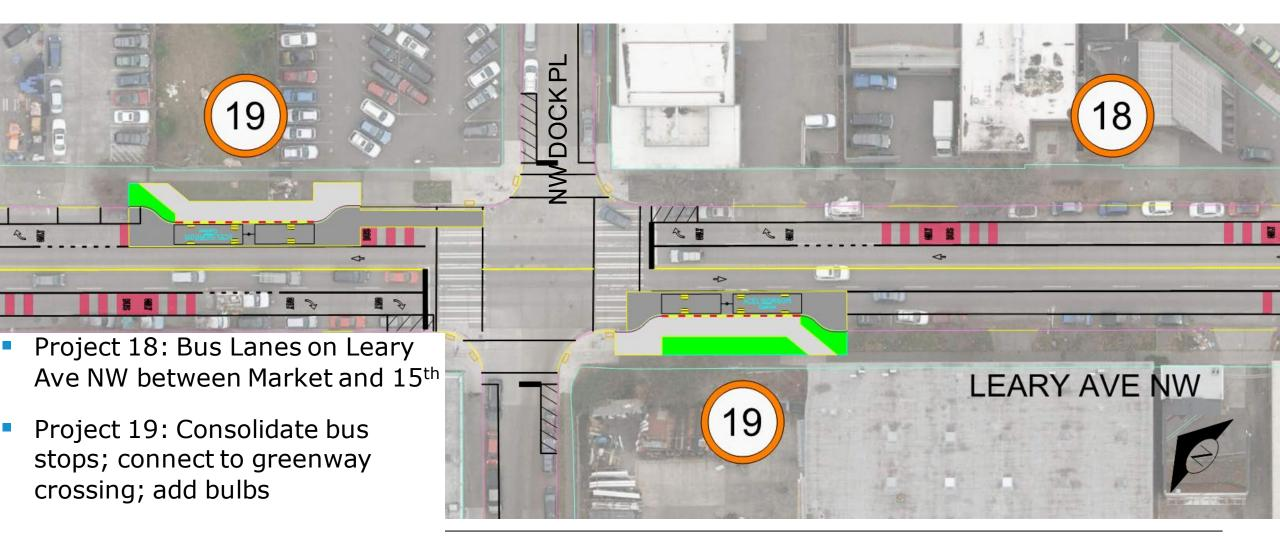






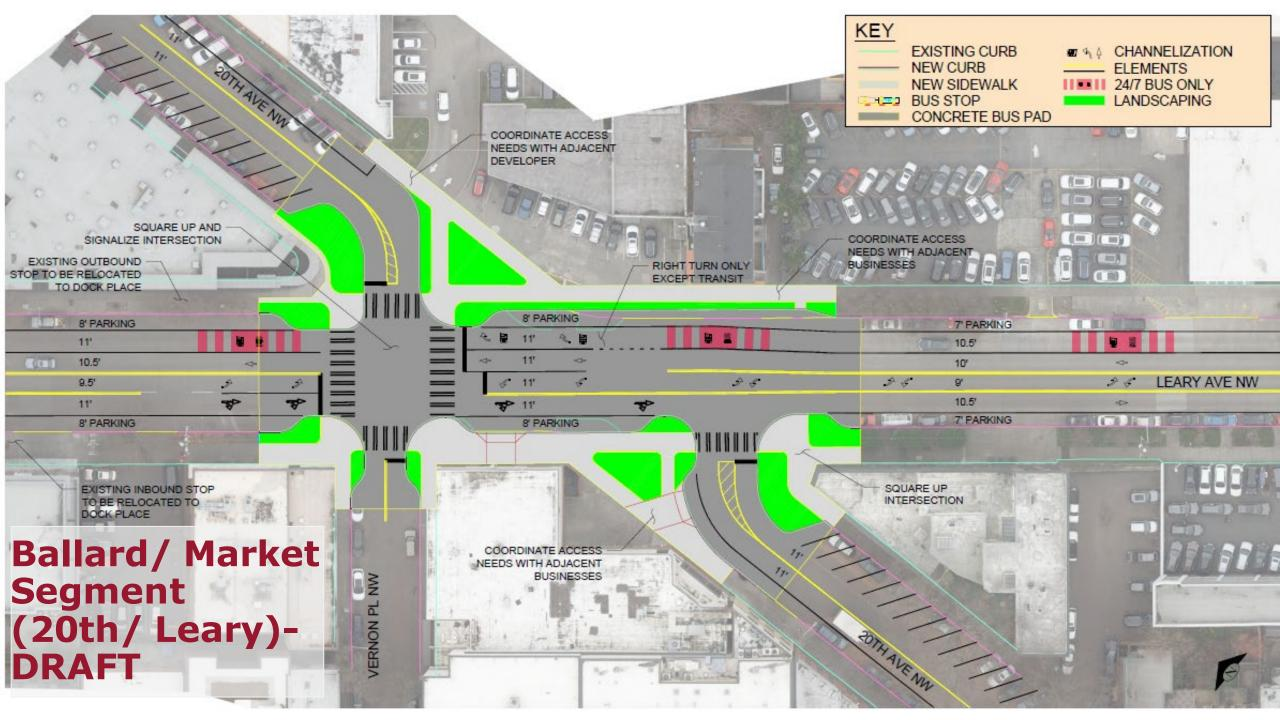
Ballard/ Market Segment - DRAFT

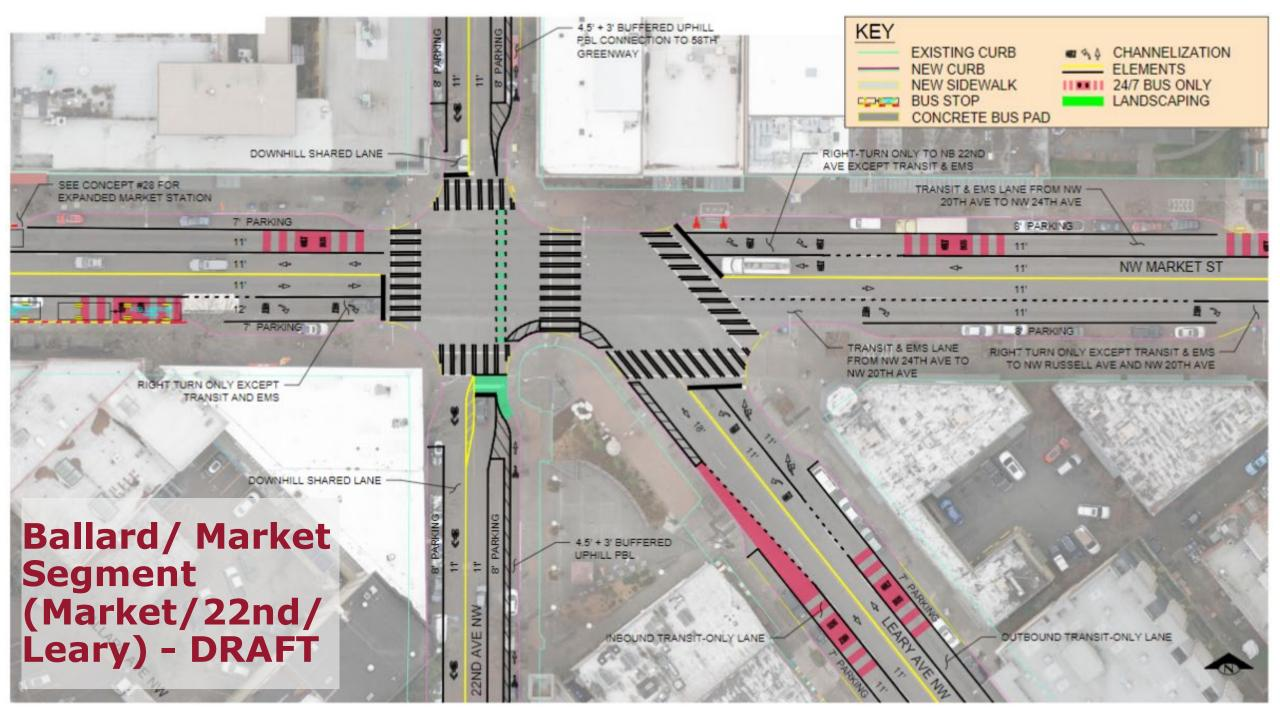














5 Current Schedule

Funding

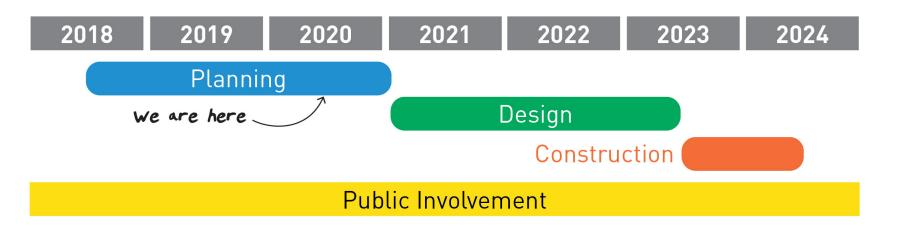






Route 40 TPMC Project Schedule





Planning

What we do: Collect traffic and transit data, review previously completed studies, develop concepts and gather community experiences to define options.

Design

What we do: We work with the community and produce a more detailed project design.

Construction

What we do: We construct the project and keep the community informed on the latest construction updates, schedule, and expected impacts.







Route 40 TPMC Project Funding



Funding Source	Funding Amount
Move Seattle Levy	\$9.5M
Local	\$0.1M
Leverage	\$3.4M
Identified Leverage	\$10.0M
Total Budget	\$23.0M







6 Next Steps







Next Steps



- Use community feedback to shape draft concepts
- Perform technical evaluations of concepts, including operational review, cost estimating, and construction feasibility
- Partner agency and stakeholder coordination on revised concepts
- Advance select concepts to 30% design
- Future opportunities for input







Comments/Questions?

Route40@seattle.gov

http://www.seattle.gov/transportation/route40





